# LANDSCAPE NOTES

### GENERAL NOTES:

- DRAWINGS AND SPECIFICATIONS, AS INSTRUMENTS OF SERVICE, ARE THE PROPERTY OF WSP CANADA GROUP LIMITED - LANDSCAPE ARCHITECTURE. THE COPYRIGHT IN THE SAME BEING RESERVED TO THEM. NO REPRODUCTION MAY BE MADE WITHOUT THE PERMISSION OF WSP CANADA GROUP LIMITED - LANDSCAPE ARCHITECTURE.
- 2. THE CONTRACTOR IS TO VERIFY DIMENSIONS AND DATA NOTED HEREIN WITH CONDITIONS ON THE SITE AND IS HELD RESPONSIBLE FOR REPORTING DISCREPANCIES TO WSP CANADA GROUP LIMITED, FOR ADJUSTMENT. NO VARIATIONS OR MODIFICATIONS TO WORK SHOWN SHALL BE IMPLEMENTED WITHOUT PRIOR WRITTEN APPROVAL FROM WSP CANADA GROUP LIMITED.
- 3. REFER TO PROJECT DRAWINGS AND SPECIFICATION DOCUMENTS FOR REQUIREMENTS OF ALL PROPOSED WORKS INCLUDING REMOVALS, GRADING, LANDSCAPE WORKS, PLANTING, RESTORATION, ETC..
- 4. EXTENT OF WORK SHOWN IS TO CONVEY INTENT ONLY. EXTENT OF CONSTRUCTION IS TO BE VERIFIED ON SITE PRIOR TO CONSTRUCTION. IF THERE IS AMBIGUITY OR LACK OF INFORMATION, THE CONTRACTOR SHALL IMMEDIATELY INFORM THE CONSULTANT. ANY CHANGE THROUGH THE DISREGARDING OF THIS NOTICE SHALL BE THE RESPONSIBILITY OF THE CONTRACTOR.
- 5. THE CONTRACTOR IS RESPONSIBLE FOR ALL ABOVE/BELOW GROUND UTILITY LOCATES AND ASSOCIATED COSTS. CONTRACTOR TO VERIFY LOCATION OF ALL SERVICES PRIOR TO ANY EXCAVATION. UTILITIES TO REMAIN SHALL BE PROTECTED BY THE CONTRACTOR.
- 6. CONTRACTOR TO REVIEW ALL DRAWINGS AND REPORT ANY ERRORS, OMISSIONS, AND DISCREPANCIES TO THE CONSULTANT IN WRITING. PROPERTY LINES TO BE VERIFIED PRIOR TO INITIATING ANY CONSTRUCTION.
- 7. CONTRACTOR TO MAKE GOOD TO CONSULTANT'S SATISFACTION ALL DAMAGES THAT OCCUR DURING CONSTRUCTION.
- 8. CONTRACTOR RESPONSIBLE TO PREPARE SITE IN ORDER TO COMPLETE ALL REQUIRED SITE WORKS, AND STAGE/SCHEDULE WORKS IN A COHESIVE ORDERLY MANNER THAT BEST FULFILLS PROJECT OBLIGATIONS AND DESIGN INTENT.
- 9. ALL CONSTRUCTION TO BE CARRIED OUT IN ACCORDANCE WITH THE MOST CURRENT DESIGN STANDARDS, CRITERIA, AND SPECIFICATIONS FOR THE MUNICIPALITY, THE ONTARIO BUILDING CODE, AND LANDSCAPE ONTARIO.
- 10. QUALIFIED REGISTERED LAND SURVEYOR (OLS), ACCEPTABLE TO OWNER. TO LOCATE, CONFIRM AND PROTECT CONTROL POINTS PRIOR TO STARTING SITE WORK. PRESERVE PERMANENT REFERENCE POINTS DURING CONSTRUCTION.
- 11. WHERE INDICATED ON DRAWINGS, ALL SITE DISTURBED AREAS TO RECEIVE FINISH GRADE SURFACE OF TOPSOIL, AT DEPTHS/COMPOSITION AS SPECIFIED IN PROJECT SPECIFICATIONS. TOPSOIL TO BE TESTED, REVIEW DRAWINGS AND SPECIFICATIONS FOR FURTHER INFORMATION.
- 12. CONTRACTOR IS RESPONSIBLE FOR ALL FEES ARISING FROM THE COMPLETION OF WORKS CONVEYED BY THESE DRAWINGS AND IN THE SPECIFICATION PACKAGE. FEES INCLUDE BUT ARE NOT LIMITED TO SECURITIES, PERMIT FEES, DEPOSITS, APPLICATION FEES, LETTERS OF CREDIT, OR ANY OTHER RELATED FUNDING REQUESTS.

#### LAYOUT NOTES:

- 1. REFER TO PROJECT LAYOUT DRAWINGS AND CONTRACT DOCUMENTS FOR NOTES, SPECIFICATIONS AND DETAILS.
- 2. LAYOUT TO BE STAKED BY CONTRACTOR AND REVIEWED BY THE LANDSCAPE ARCHITECT.
- 3. CONTRACTOR TO REVIEW DRAWINGS AND REPORT ANY ERRORS, OMISSIONS, OR DISCREPANCIES TO THE CONSULTANT IN WRITING.
- 4. PROPERTY LINES TO BE VERIFIED PRIOR TO INITIATING CONSTRUCTION.

# UNDER GROUND SERVICING AND UTILITIES:

- 1. ALL UNDERGROUND SERVICE INFORMATION IS DERIVED FROM RECORDS AND SERVICES HAVE NOT BEEN LOCATED BY THE UTILITY COMPANIES OR BY DAYLIGHTING.
- 5. CONTRACTOR IS RESPONSIBLE FOR LOCATING ALL EXISTING UTILITIES ON THE SITE.
- 6. IT IS THE RESPONSIBILITY OF THE CONTRACTOR TO ARRANGE UTILITY COMPANIES OR 3RD PARTY LOCATING COMPANY FOR UTILITIES LOCATING AND PAY ALL RELATED COSTS.
- 5. IT IS THE CONTRACTOR'S RESPONSIBILITY TO HAVE ALL UTILITIES LOCATED/CONFIRMED BY
- THE UTILITY COMPANIES AND THE CONTRACTOR BEFORE CONSTRUCTION BEGINS.

  6. CONTRACTOR IS RESPONSIBLE FOR ANY DAMAGES WHICH OCCUR TO EXISTING SERVICES
- ABOVE AND BELOW GROUND DURING EXCAVATION.

  7. CONTRACTOR MUST CHECK & VERIFY ALL DIMENSIONS AND CONDITIONS ON THE JOB,
- REPORTING ALL DISCREPANCIES TO THE LANDSCAPE ARCHITECT BEFORE PROCEEDING WITH THE WORK.

# SITE PREPARATION NOTES

- 1. CONTRACTOR IS TO PROTECT ALL EXISTING SWALES, DRAINAGE COURSES, ETC., FROM SILTATION INFILTRATION.
- 2. SILT FENCE WHERE REQUIRED TO BE INSTALLED SURROUNDING ALL EXISTING CATCH BASINS, MAINTENANCE HOLES, WATER CHAMBERS, OUTLETS, AREAS OF TOPSOIL STORAGE AND AREAS OF ONGOING EXCAVATION.
- 3. CONTRACTOR SHALL BE RESPONSIBLE FOR MAINTAINING ALL SILTATION CONTROL DEVICES IN GOOD WORKING ORDER AT ALL TIMES.
- 4. CONTRACTOR SHALL INSPECT SUCH DEVICES DAILY AND AFTER EACH RAINFALL EVENT.
- 5. CONTRACTOR IS RESPONSIBLE FOR RE-ALLOCATING AND ADJUSTING SEDIMENTATION/EROSION CONTROL MEASURES TO SUIT THE VARIOUS STAGES OF EARTHWORKS OF THE PROJECT. STAGING OF WORKS IN A LOGICAL RESPONSIBLE MANNER IS THE CONTRACTOR'S RESPONSIBILITY, AND RE-LOCATION/IMPLEMENTATION OF SEDIMENT/EROSION CONTROL MEASURES TO SUIT WORKS IS REQUIRED.
- 6. AREAS DESIGNATED FOR EXCAVATION, FILL, EMBANKMENT, AND STRUCTURAL WORKS SHALL
- BE CLEARED, GRUBBED AND STRIPPED OF TOPSOIL.

  7. REMOVED TOPSOIL SHALL BE STOCKPILED FOR FUTURE USE AS SPECIFIED AND AS DIRECTED
- BY SITE CONSULTANT.

  8. ALL CONSTRUCTION VEHICLES TO ENTER SITE AT APPROVED LOCATIONS ONLY.
- 9. ANY REFUSE, GARBAGE, OR OTHER DEBRIS ON SITE MUST BE REMOVED AND DISPOSED OF OFF SITE AT THE EXPENSE OF THE CONTRACTOR.
- 10. IF THE PROJECT SITE IS LOCATED WITHIN A DESIGNATED AREA THAT RESTRICTS THE REMOVAL AND TRANSPORT OF ALL WOOD AND WOOD PRODUCTS. CONTRACTOR TO CONFORM TO ALL RULING LEGISLATION PERTAINING TO THE REMOVAL OF WOOD/TREE PRODUCTS.
- 11. CONTRACTOR TO DETERMINE POINTS OF CONSTRUCTION ACCESS AND RESTORE SITE TO EXISTING OR BETTER CONDITION AFTER THE COMPLETION OF CONSTRUCTION.
- 12. ABSOLUTELY NO PARKING AND NO STORAGE OF EQUIPMENT OR MATERIALS IN AREAS TO REMAIN UNDISTURBED. ANY DAMAGE TO SUCH AREAS MUST BE RECTIFIED TO EXISTING OR BETTER CONDITIONS AT THE EXPENSE OF THE CONTRACTOR.
- 13. CONTRACTOR TO WORK WITHIN GUIDELINES FOR THE MUNICIPALITY'S NOISE BY-LAWS.

## DRAINAGE FLOWS, WATER MAINTENANCE AND STABILIZATION NOTES

- 1. ALL WORKS ON PERMANENT STRUCTURES AND ELEMENTS SHALL BE CARRIED OUT IN AREAS FREE FROM WATER/FLOW.
- 2. THE CONTRACTOR SHALL ALSO FURNISH, INSTALL, OPERATE AND MAINTAIN ALL NECESSARY PUMPING, FILTRATION BAGS, AND OTHER EQUIPMENT AND METHODS REQUIRED FOR REMOVAL OF WATER FROM VARIOUS PARTS OF THE WORK AND FOR MAINTAINING THE EXCAVATIONS, FOUNDATIONS, AND OTHER PARTS OF THE WORKS FREE FROM WATER/FLOW AS REQUIRED AND AS DIRECTED BY SITE CONSULTANT.
- 3. AFTER HAVING SERVED THEIR PURPOSE, ALL TEMPORARY PROTECTIVE WORKS SHALL BE REMOVED OR LEVELED AND GRADED TO THE EXTENT REQUIRED TO PREVENT OBSTRUCTION OF THE FLOW OF WATER TO THE SWALES, SPILLWAY/OUTLET WORKS.
- 4. SWALE DIVERSIONS/SEDIMENTATION CONTROL DEVISES SHALL BE MAINTAINED UNTIL THE FULL STORM FLOW CAN BE PASSED THROUGH THE PERMANENT WORKS.
- 5. ALL EXPOSED/DISTURBED SURFACES OF GRADING/PROJECT WORKS, SHALL BE STABILIZED BY TOPSOIL, SEEDING, VEGETATION, FERTILIZING, MULCHING AND ALL OTHER WORKS AS PER PLANS, IN LOCATIONS AS NOTED ON PLANS AND AS DIRECTED BY SITE CONSULTANT.

# **GRADING NOTES:**

- 1. CONTRACTOR TO ENSURE POSITIVE DRAINAGE OF ALL AREAS WITHIN THE LIMIT OF THE CONTRACT
- 2. ENSURE TRANSITION OF EXISTING AND NEW GRADES, SURFACES AND ANY PAVING IS SMOOTH. (I.E. NO ABRUPT CHANGE IN ELEVATION.)
- 3. ENSURE GRADING TRANSITIONS BETWEEN AREAS OF VARYING PROPOSED SLOPES IS
- SMOOTH, TRANSITIONAL AND BLENDED WITHOUT ABRUPT DIFFERENCES.

  4. MAXIMUM SLOPE ON PAVING SURFACES TO BE AS SHOWN ON PLAN AND TO CONSULTANT'S
- SATISFACTION.
  5. PROPOSED ELEVATIONS ALONG LIMIT OF CONTRACT MUST MATCH EXISTING ELEVATIONS.
- 6. NOTIFY CONSULTANT IMMEDIATELY, IN WRITING, IF ANY DISCREPANCIES WITH STATED REQUIREMENTS ARE DISCOVERED.
- 7. AREAS TO BE SODDED AND SEEDED SHALL BE TOPSOILED AS PER PROJECT DRAWINGS AND SPECIFICATIONS. ROUGH GRADE BELOW FINISHED GRADE TO ALLOW FOR TOPSOIL INSTALLATION AND FINISH GRADING.

#### **GENERAL PLANTING NOTES:**

## PROJECT WORKS PRIMARILY TO CONSIST OF:

- SURVEY, LAYOUT AND STAKING/IDENTIFICATION AND MAINTENANCE OF ALL PLANTING BED LIMITS/OUTLINES/DELINEATION AS SHOWN WITHIN PROJECT DRAWINGS (BED OUTLINES/IDENTIFICATION TO REMAIN AND TO BE REMOVED AS PER PROJECT DRAWINGS).
- 2. SUPPLY AND INSTALLATION OF SPECIMEN TREE AND SHRUB PLANT MATERIAL SPECIES, AND HERBACEOUS (PERENNIAL AND GRASSES) SPECIES, AS NOTED WITHIN PROJECT DESIGN DRAWINGS AND AS PER DETAILS.
- PLANTING SOIL FOR TREES TO BE PREPARE AS PER PROPORTIONS, NOTED OF PLANTING DETAILS, AND AS PER DEPTH AND VOLUME NOTES.
- 4. SUPPLY AND INSTALL SOD IN AREAS NOTED ON PROJECT DRAWINGS.
- 5. SUPPLY AND INSTALL SEEDING WITH COMPOSTED TOPSOIL IN AREAS NOTED ON PROJECT DRAWINGS.
- 6. SUPPLY AND INSTALL CONTINUOUS MULCH LAYER WITHIN SHRUB/HERBACEOUS PLANTING BEDS, 75mm MINIMUM DEPTH, CONSISTING OF SHREDDED PINE BARK MULCH.
- 7. LAYOUT OF TREES TO BE STAKED BY CONTRACTOR AND TO THE LANDSCAPE ARCHITECT'S SATISFACTION PRIOR TO INSTALLATION OF THE TREES. IN GENERAL, TREES TO BE 3.0m MIN FROM LIGHT STANDARDS, HYDRANTS, TRANSFORMERS AND OTHER FEATURES, UNLESS OTHERWISE NOTED OR DIRECTED.
- 8. ANY IMPORTED TOPSOIL TO CONFORM TO MUNICIPALITY GUIDELINES.
- 9. PLANTING SHALL BE CARRIED OUT IN ACCORDANCE WITH MUNICIPALITY GUIDELINES AND DETAIL DRAWINGS. PLANTS SHALL BE TRUE TO NAME, SIZE AND ROOT CONDITIONS AND CONFORM TO THE STANDARDS OF THE CANADIAN NURSERY TRADES ASSOCIATION.
- 10. ALL PLANTING BEDS TO BE CONTINUOUS TYP.
- 11. ALL AREAS NOT DESIGNATED FOR PLANTING OR PAVING TO RECEIVE TOPSOIL AND SOD (TYP.) AS PER SPECIFICATIONS UNLESS OTHERWISE NOTED. THESE AREAS ARE NOT NECESSARILY INDICATED ON PLANS.
- 12. CONTRACTOR IS RESPONSIBLE FOR REGULAR MAINTENANCE/GROOMING OF PLANTING BEDS
- AND MULCH LAYERS DURING WARRANTY PERIOD.

  13. ALL PLANT MATERIALS ARE TO BE SOURCED FROM SOUTHERN ONTARIO TO PRESERVE LOCAL GENETICS. IDENTIFICATION OF PLANT MATERIAL WILL BE VERIFIED IN THE FIELD BY A QUALIFIED PROFESSIONAL PRIOR TO INSTALLATION. PROOF OF GENETICS, NURSERY TAGS AND PACKAGING IDENTIFICATION WILL BE MADE AVAILABLE TO THE CONSULTANT FOR
- 14. INSTALLATION OF ANY BARE ROOT MATERIAL TO OCCUR ONLY DURING PLANT DORMANT SEASON LATE FALL, OR EARLY SPRING.
- 15. AVOID INSTALLATION OF PLANT MATERIAL DURING DRY, MID-SUMMER PERIODS.
- 16. ANY REQUIRED SEEDING TO BE CARRIED OUT DURING EARLY SPRING (MAY JUNE 15) OR LATER FALL (SEPTEMBER -OCTOBER) TO IMPROVE GERMINATION RATES OF SEEDS AND SURVIVORSHIP OF PLANTS.
- 17. ALL AREAS TO RECEIVE SPECIFIC HERBACEOUS PLANTING INSTALLATIONS AND BROADCAST SEED ARE TO BE CULTIVATED (TILLED) TO A MINIMUM DEPTH OF 150mm.
- 18. THE SEEDING OPERATION SHALL NOT COMMENCE UNTIL THE CONSULTANT HAS REVIEWED THE SURFACE PREPARATION, THE SEED MIXTURES BEING APPLIED, THE LAYOUT OF THE PERMANENT SEED MIXES LOCATIONS, AND THE DIFFERENT COVER TYPES.
- 19. PRIOR TO APPLICATION OF SEED AND FOLLOWING SOIL TILLING ALLOW 1 WEEK FOR ANY WEEDS TO GERMINATE. REMOVE WEEDS IN THEIR ENTIRETY.
- 20. PROPOSED PLANTING OPERATIONS IN EXISTING CONDITIONS WHERE EROSION CONTROL MAT EXISTS, CONTRACTOR TO ENSURE OPERATIONS INCLUDING TEMPORARY PEELING BACK OF MAT FOR EASE OF INSTALLATION, WILL RESULT IN MINIMUM DISRUPTION, AND RE-INSTALLATION AND SECURING MAT PROPERLY TO CONSULTANT'S SATISFACTION UPON COMPLETION OF PLANTING/SEEDING WORKS.
- 21. WATERING OPERATIONS TO BE CARRIED OUT AS PER SPECIFICATIONS, AND GERMINATION OF ANY APPLIED SEED TO BE MONITORED BY CONTRACTOR ON REGULAR BASIS TO ENSURE GOOD GERMINATION AND CONTROL/REMOVAL OF ANY WEEDS.
- 22. CONTRACTOR TO ENSURE ALL DISTURBED AREAS RECEIVED SPECIFIED DEPTH OF TOPSOIL AND SEEDING APPLICATION OF SPECIES OR SOD AS NOTED WITHIN PROJECT DRAWINGS.
- 23. ALL PLANTING BEDS TO BE MAINTAINED AND INSPECTED BY THE CONTRACTOR ON A REGULAR BASIS (BI-WEEKLY DURING SPRING/SUMMER SEASON), WITH CONTRACTOR REMOVING ALL WEEDS AND NON-SPECIFIED PLANT INVASION; MAINTAINING MINIMUM DEPTH OF MULCH COVER, AND REGULAR WATERING, FOR ENTIRE DURATION OF 2-YEAR WARRANTY PERIOD.

## PLANTING SOIL AND BED PREPARATION:

- 1. PLANTING SOIL SHALL NOT BE USED TO CONSTRUCT PERMANENT BERMS.
- 2. ALL PLANTING SOIL SHOULD BE FREE OF SUBSOILS, CLAY, STONES, ROOTS, EXCESS WATER, FROST AND OTHER EXTRANEOUS MATTER.
- 3. PREPARE PLANTING BEDS PRIOR TO ARRIVAL OF PLANT MATERIAL ON SITE.
- 4. EXCAVATE PER PLANTING DETAILS. THE FOREGOING PROPORTIONS ARE SUBJECT TO CHANGE UPON RECEIPT OF PLANTING SOIL ANALYSIS.
- 5. PLANTING SOIL IS TO BE THOROUGHLY MIXED TO ELIMINATE AIR POCKETS AND PREVENT SETTLEMENT.

# SOD AND FERTILIZING

- 1. CONTRACTOR TO SUPPLY AND INSTALL TOPSOIL AND SOD TO ALL BOULEVARD AREAS AND ALL AREAS NOT DESIGNATED FOR PAVING, PLANTING, OR SEEDING.
- 2. SOD SHALL BE No. 1 CERTIFIED CULTIVATED TURF GRASS.
- 3. ALL SOD SHALL BE GUARANTEED FOR ONE (1) YEAR FOLLOWING SUBSTANTIAL PERFORMANCE.
- 4. SODDING SHALL CONFORM TO LANDSCAPE ONTARIO'S 'GENERAL LANDSCAPE SPECIFICATIONS'.
- 5. TOPSOIL SHALL BE EVENLY SPREAD OVER SUBGRADE AND LOOSELY COMPACTED TO 150mm MINIMUM DEPTH.
- 6. ALL STONES AND DEBRIS OVER 20mm DIA. SHALL BE REMOVED.
- 7. SOD SHALL BE PLACED WITH STAGGERED BUTT JOINTS, WATERED THOROUGHLY, AND ROLLED WHEN DRY.
- 8. LAY SOD SECTIONS PERPENDICULAR ON SLOPES GREATER THAN 3:1 AND SECURE WITH WOODEN PEGS. WOODEN PEGS TO BE 17 X 17 X 300mm. PLACE PEGS 3 PER SQUARE METRE, 100mm BELOW TOP EDGE TO PREVENT SHIFTING OF SOD AND DRIVE PEGS FLUSH WITH TOP OF SOD SOIL. PROVIDE A MINIMUM OF 2 STAKES PER ROLL OF SOD.
- 9. MAINTAIN SODDED AREA FROM THE TIME OF INSTALLATION UNTIL THIRTY (30) CALENDAR DAYS AFTER ALL SODDED AREAS HAVE BEEN REVIEWED BY THE CONSULTANT AND A CERTIFICATE OF SUBSTANTIAL PERFORMANCE IS ISSUED.
- 10. MAINTENANCE SHALL INCLUDE ALL NECESSARY MEASURES TO ESTABLISH AND MAINTAIN GRASS IN A HEALTHY, VIGOROUS GROWING CONDITION.
- 11. MAINTENANCE SHALL INCLUDE, BUT NOT BE LIMITED TO THE FOLLOWING WORK:
- a) MOWING AT REGULAR INTERVALS TO MAINTAIN A MAXIMUM HEIGHT OF 60mm. DO NOT CUT MORE THAN 1/3 OF THE GRASS HEIGHT AT ANY ONE MOWING. TRIM AND CLIP EDGES. REMOVE CLIPPINGS AFTER MOWING AND TRIMMING.
- b) WATERING WHEN REQUIRED IN SUFFICIENT QUANTITIES AND AT A FREQUENCY TO PREVENT SOD FROM DRYING OUT AND TO MAINTAIN SOIL UNDER SOD CONTINUOUSLY MOIST TO A DEPTH OF 75 TO 100mm.
- c) FERTILIZE SODDED AREAS ONE MONTH AFTER SODDING WITH 2:1:1 RATIO FERTILIZER. SPREAD EVENLY AT A RATE AS PER MANUFACTURER'S INSTRUCTIONS AND WATER IN WELL, WITH A MINIMUM DEPTH OF INFILTRATION AS PREVIOUSLY MENTIONED.

#### PLANTING MATERIAL DELIVERY AND INSPECTION:

- 1. SPRAY ALL PLANT MATERIAL WITH ANTI DESICCANT PRIOR TO TRANSPORT.
- 2. KEEP ALL ROOTS AND ROOTBALLS MOIST PRIOR TO PLANTING.
- 3. OBTAIN LANDSCAPE ARCHITECT'S REVIEW ON ALL PLANT MATERIAL AT SOURCE OR UPON DELIVERY, PRIOR TO COMMENCEMENT OF PLANTING WORK.
- 4. THE REVIEW OF PLANT MATERIAL PRIOR TO PLANTING SHALL NOT IMPAIR THE RIGHT OF THE LANDSCAPE ARCHITECT TO REJECT PLANTS AFTER PLANTING, WHICH HAVE BEEN DAMAGED, OR WHICH IN ANY WAY DO NOT CONFORM TO THE SPECIFICATIONS.
- 5. SUBSTITUTIONS OF SIZE, OR WITH OTHER PLANT MATERIAL WILL ONLY BE ALLOWED WITH THE WRITTEN NOTICE OF THE CONSULTANT. SUBSTITUTIONS ARE SUBJECT TO APPROVAL BY THE MUNICIPALITY.

6. ALL MATERIAL MUST CONFORM TO THE SIZES SHOWN ON THE PLANT LIST, EXCEPT WHERE

- LARGER PLANT MATERIAL IS USED WHEN REVIEWED BY THE CONSULTANT. USE OF LARGER PLANTS WILL NOT INCREASE THE CONTRACT PRICE. UNDERSIZED MATERIAL WILL BE REJECTED.
- 7. ALL SHRUBS AND TREES SHALL CONFORM TO THE PRESENT STANDARDS OF THE CANADIAN NURSERY TRADES ASSOCIATION FOR SIZE AND SPECIES.
- 8. PLANTS ARE TO BE NURSERY GROWN UNDER PROPER CULTURAL CONDITIONS, IN PARTICULAR WITH RESPECT TO SPACING, PEST AND DISEASE CONTROL, AND BRANCH AND
- ROOT PRUNING.

  9. TREES ARE TO HAVE STRAIGHT STURDY TRUNKS.
- 9. TREES ARE TO HAVE STRAIGHT STURDY TRUNKS.

  10. TREES SHALL BE WELL BRANCHED AND BALANCED WITH A STRONG CENTRAL LEADER.
- 11. DECIDUOUS SHADE TREES SHALL BE FREE OF BRANCHES LESS THAN 1.8M ABOVE THE GROUND.

# TOPSOIL:

- 1. OBTAIN EVENLY MIX TOPSOIL FROM STOCKPILE IF IT MEETS THE REQUIREMENTS OF THE
- PROJECT SPECIFICATIONS.

  2. CONTRACTOR SHALL HAVE THE TOPSOIL (BOTH FROM STOCKPILE AND IMPORTED) TESTED BY AN OMAFRA ACCREDITED SOIL TESTING LABORATORIES IN ONTARIO. SUBMIT THE SOIL
- TESTING RESULTS TO THE LANDSCAPE ARCHITECT FOR REVIEW.

  6. CONTRACTOR SHALL BE RESPONSIBLE FOR THE TESTING OF TOP SOIL AND ALL RELATED
- 7. CONTRACTOR SHALL AMEND THE TOPSOIL AS PER THE RECOMMENDATIONS FROM THE SOIL
- 8. ALL TOPSOIL TO BE FREE OF SUBSOILS, CLAY, STONES GREATER THAN 20mm, ROOTS, EXCESS WATER, FROST AND OTHER EXTRANEOUS MATTER.

# GUARANTEE AND FINAL INSPECTION:

- 1. AT THE COMPLETION OF PLANTING OPERATIONS, REMOVE ALL SURPLUS MATERIAL FROM THE
- SITE AT NO EXTRA COST.

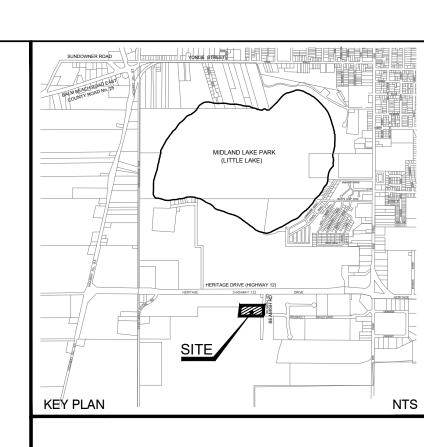
  2. MAKE GOOD ALL DAMAGE RESULTING FROM PLANTING OPERATIONS AT NO EXTRA COST.
- PLANT MATERIAL SHALL BE GUARANTEED FOR A MINIMUM OF TWO YEARS FROM THE ISSUE DATE OF THE CERTIFICATE OF SUBSTANTIAL PERFORMANCE.
   ALL PLANTS SHALL BE REVIEWED AT THE END OF THE GUARANTEE PERIOD. PLANTS WHICH,

SATISFACTION, SHALL BE REPLACED AT NO EXTRA CHARGE.

AT THAT TIME, ARE NOT IN HEALTHY VIGOROUS GROWING CONDITION, TO THE CONSULTANT'S

# WATERING PROGRAM:

1. CONTRACTOR TO BE RESPONSIBLE FOR IRRIGATION OF ALL PLANT MATERIALS WITHIN THE SITE FOR PERIOD OF TWO YEARS AFTER ACCEPTANCE.



SITE PLAN APPROVAL

This drawing is approved under Section 41 of the Planning Act by Council of the Town of Midland by Resolution No.\_\_\_\_ passed the \_\_\_\_ day of \_\_\_\_\_\_, or by the Executive Director, Planning Building, and By—law on the\_\_of\_\_\_\_, \_\_\_ pursuant to By—law 2013—13.

Adam Farr, MCIP, RPP

# NOT FOR CONSTRUCTION

# ALL DIMENSIONS AND ELEVATIONS ARE IN

METRES UNLESS OTHERWISE NOTED.					
6	ISSUED FOR SITE PLAN AGREEMENT	WSP	2022-10-06		
5	RE-ISSUED FOR SPA	WSP	2022-02-04		
4	RE-ISSUED FOR SPA	WSP	2020-05-22		
3	RE-ISSUED FOR SPA	WSP	2020-02-18		
2	ISSUED FOR SPA	WSP	2019-03-01		
1	ISSUED FOR REVIEW	WSP	2019-01-30		
No.	REVISIONS TO DRAWING	BY	DATE		

ALL PREVIOUS ISSUES OF THIS DRAWING ARE SUPERSEDED
CLIENT

TRIPAR

MUNICIPALITY

SHEET TITLE

Town of Midland

16928 HIGHWAY 12, MIDLAND ON HOTEL AND CONFERENCE CENTRE

LANDSCAPE GENERAL NOTES

CONSULTANT

100 Commerce Valley Dr. West, Thornhill, ON Canada L3T 0A1 t: 905.882.1100 f: 905.882.0055 www.wsp.com



DESIGNED DRAWN CHECKED
M.L. S.I C.B

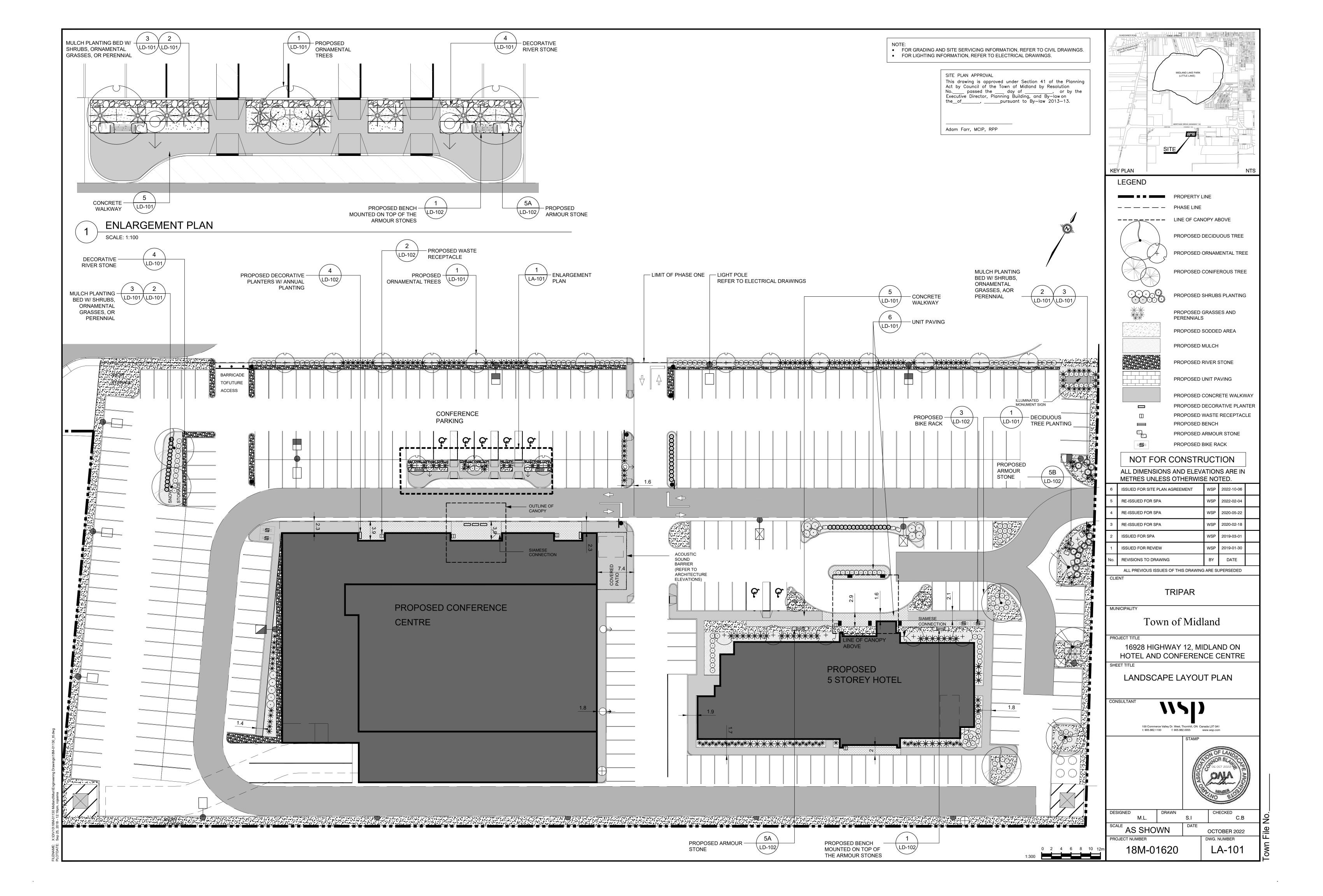
SCALE DATE

PROJECT NUMBER 18M-01620

LA-100

OCTOBER 2022

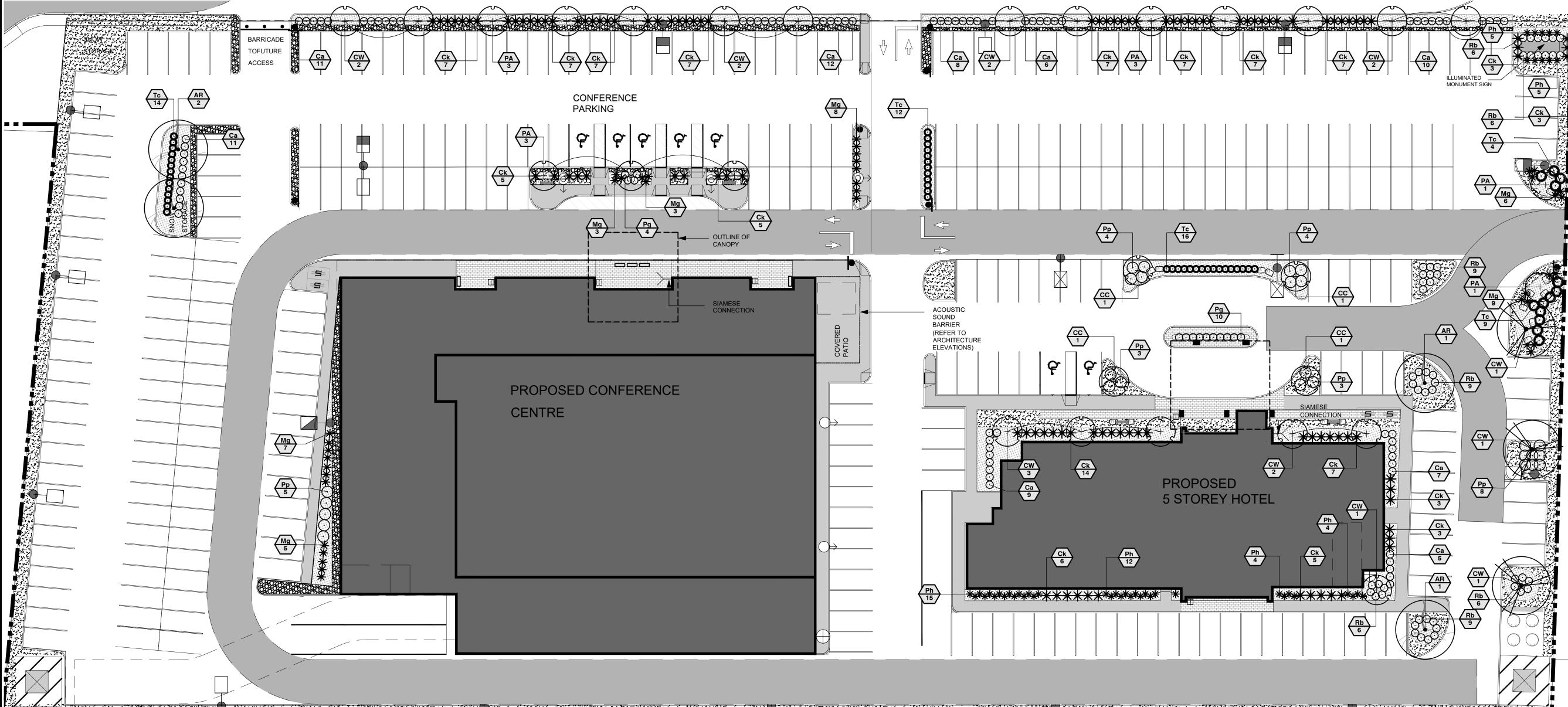
DWG. NUMBER

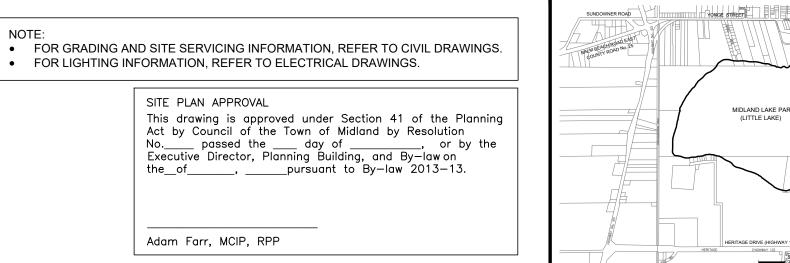


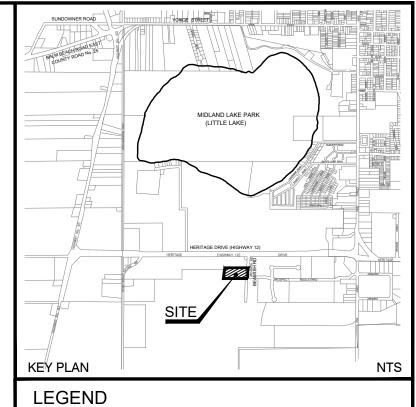
DECIDUOUS TREES	QTY	BOTANICAL NAME	COMMON NAME	SIZE	REMARKS
AR	4	Acer rubrum	Red Maple	60mm Cal.	
QM	3	Quercus macrocarpa	Burr Oak	60mm Cal.	
ORNAMENTAL TREES	QTY	BOTANICAL NAME	COMMON NAME	SIZE	REMARKS
CC	4	Cercis canadensis	Eastern Redbud	40mm Cal.	
CW	14	Cornus florida `White`	White Flowering Dogwood	40mm Cal.	
PA	11	Prunus americana	American Plum	40mm Cal.	
DECIDUOUS SHRUBS	QTY	BOTANICAL NAME	COMMON NAME	SIZE	REMARKS
Ca	79	Cornus alba `Bud`s Yellow`	Bud`s Yellow Dogwood	600mm	
Рр	27	Pinus mugo `Pumilio`	Mugo Pine	600mm	
Pg	14	Potentilla fruticosa `Gold Star`	Gold Star Potentilla	2 gal.	
Rb	51	Rosa blanda	Smooth Rose	600mm	
EVERGREEN SHRUBS	QTY	BOTANICAL NAME	COMMON NAME	SIZE	REMARKS
Тс	55	Taxus canadensis	American Yew	600mm	
GRASSES	QTY	BOTANICAL NAME	COMMON NAME	SIZE	REMARKS
Ck	110	Cornus alba `Kesselringii`	Tatarian Dogwood	3 gal.	
Mg	41	Miscanthus sinensis `Gracillimus`	Maiden Grass	1 gal.	
Ph	45	Panicum virgatum `Hanes Hearns`	Red Switch Grass	1 gal.	

- CHECK ALL QUANTITIES.
- REPORT ANY DISCREPANCIES TO THE LANDSCAPE ARCHITECT.
- THE QUANTITIES INDICATED ON THE PLAN SUPERSEDE THE TOTALS OF THE PLANT LIST.
  THE LAYOUT OF ALL PLANT MATERIAL IS TO BE APPROVED BY THE LANDSCAPE ARCHITECT PRIOR TO PLANTING.
- SOIL PROFILE TO BE SUITABLE QUALITY FOR TREE TO THRIVE AND MATURE. SOIL TESTING SHOULD BE COMPLETED. IF
- CONDITIONS ARE POOR TO FAIR, CONSIDER SOIL AMENDMENT AND/OR REPLACEMENT.

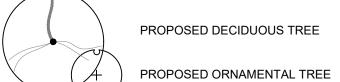
   GOOD QUALITY SOIL SHOULD BE MIN 900mm DEEP AND HAVE GOOD DRAINAGE BELOW.







# PROPERTY LINE PHASE LINE LINE OF CANOPY ABOVE



PROPOSED CONIFEROUS TREE

\_\_\_\_\_

PROPOSED SHRUBS PLANTING

PROPOSED GRASSES AND PERENNIALS

PROPOSED SODDED AREA

PROPOSED MULCH

PROPOSED RIVER STONE

PROPOSED UNIT PAVING

PROPOSED CONCRETE WALKWAY

□ PROPOSED DECORATIVE PLANTER□ PROPOSED WASTE RECEPTACLE

PROPOSED BENCH
PROPOSED ARMOUR STONE

PROPOSED BIKE RACK

# NOT FOR CONSTRUCTION

ALL DIMENSIONS AND ELEVATIONS ARE IN METRES UNLESS OTHERWISE NOTED.

	6	ISSUED FOR SITE PLAN AGREEMENT	WSP	2022-10-06		
	5	RE-ISSUED FOR SPA	WSP	2022-02-04		
	4	RE-ISSUED FOR SPA	WSP	2020-05-22		
	3	RE-ISSUED FOR SPA	WSP	2020-02-18		
	2	ISSUED FOR SPA	WSP	2019-03-01		
	1	ISSUED FOR REVIEW	WSP	2019-01-30		
i i	No.	REVISIONS TO DRAWING	BY	DATE		

ALL PREVIOUS ISSUES OF THIS DRAWING ARE SUPERSEDED

TRIPAR

MUNICIPALITY

Town of Midland

JECT TITLE


16928 HIGHWAY 12, MIDLAND ON HOTEL AND CONFERENCE CENTRE

\_\_\_\_\_

PLANTING PLAN

NS D

100 Commerce Valley Dr. West, Thornhill, ON Canada L3T 0A1 t: 905.882.1100 f: 905.882.0055 www.wsp.com

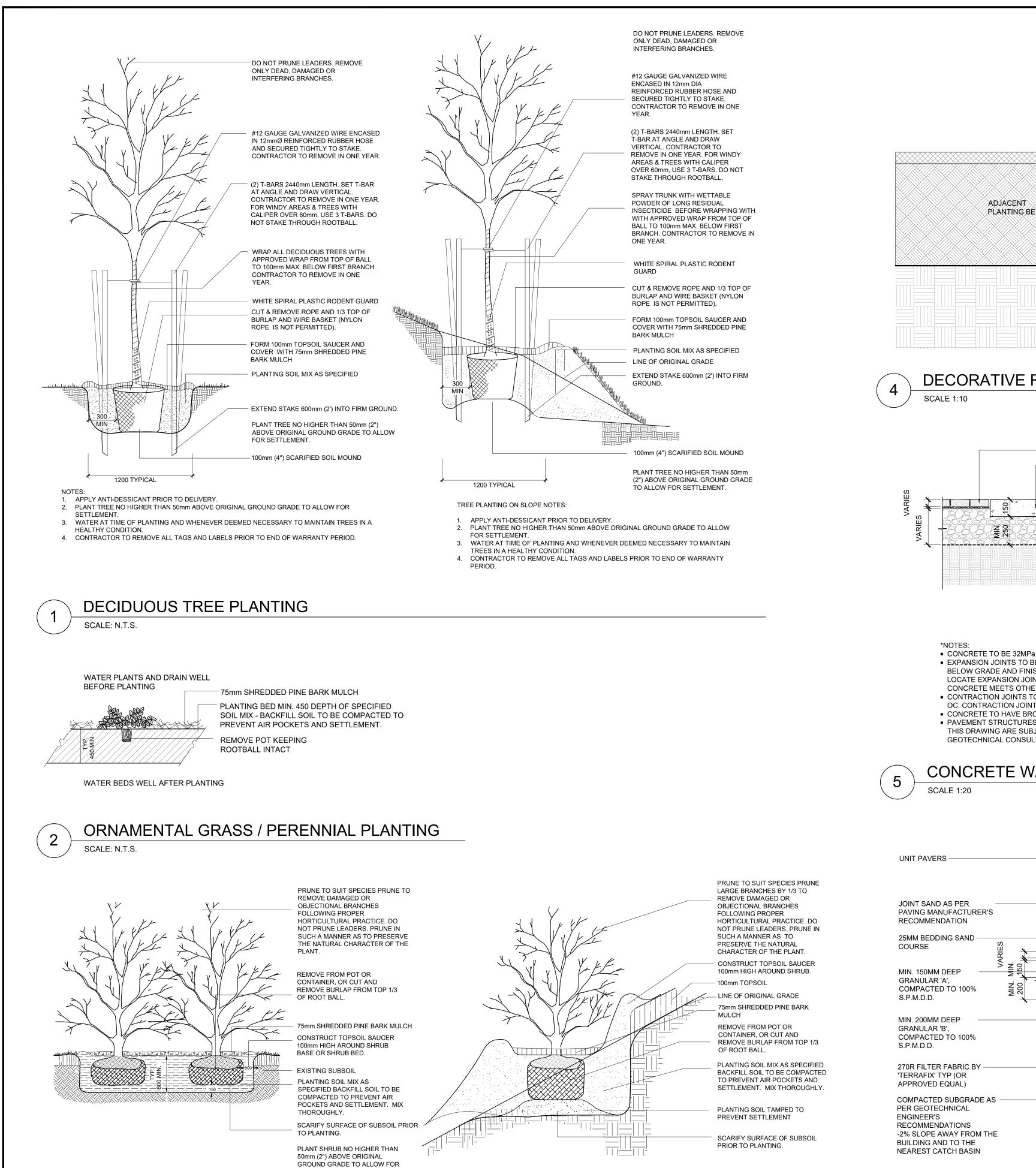



DESIGNED M.L. DRAWN S.I CHECKED C.B

SCALE AS SHOWN OCTOBER 2022

PROJECT NUMBER DWG. NUMBER


18M-01620 LA-201





**UNIT PAVING AT GRADE** 

SCALE 1:20



NOT FOR CONSTRUCTION

WSP 2022-10-06

WSP 2022-02-04

WSP 2020-05-22

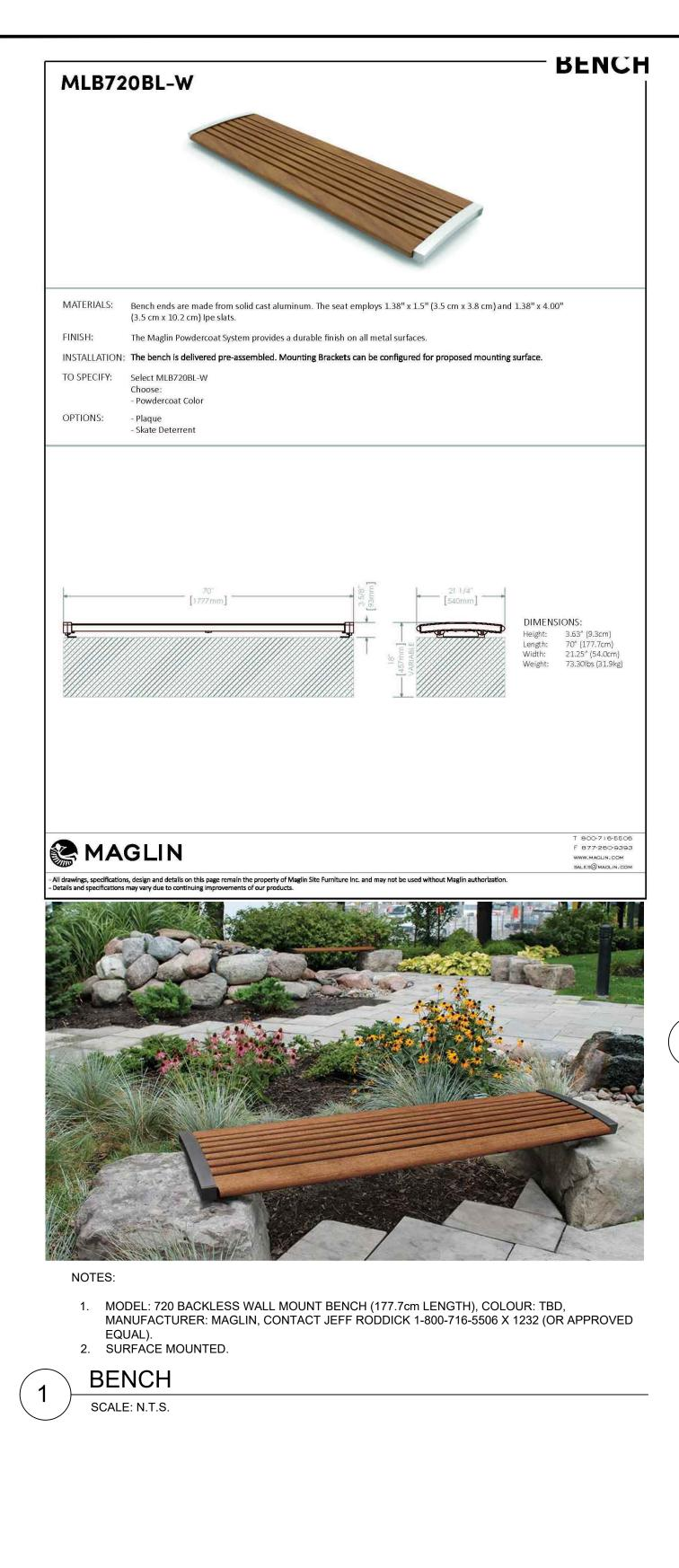
MIDLAND LAKE PARK (LITTLE LAKE)

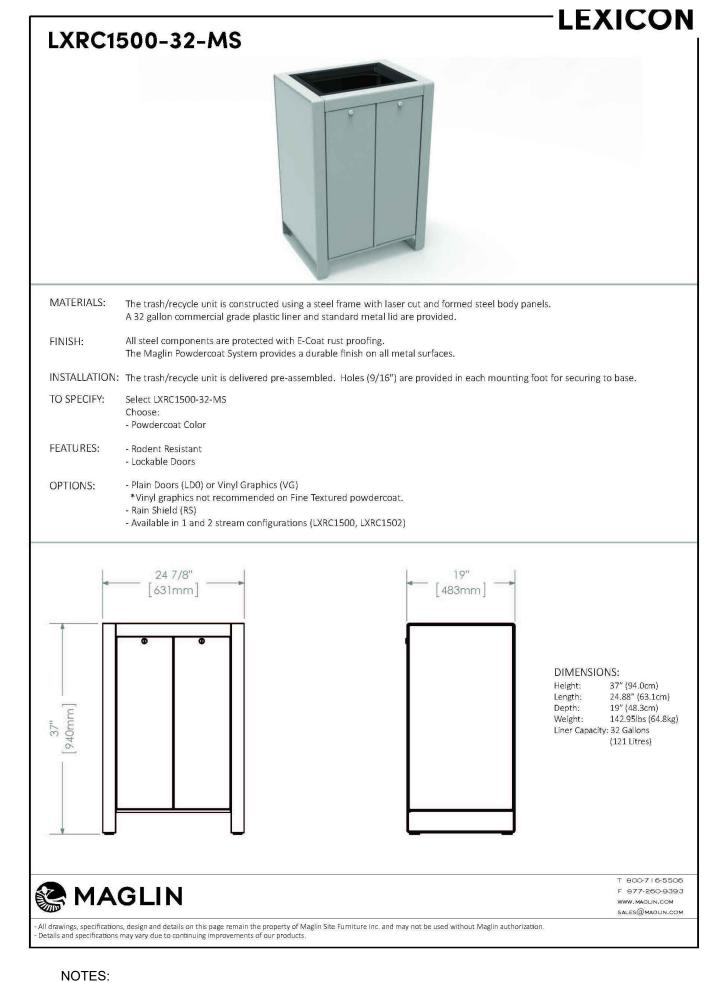
3. WATER AT TIME OF PLANTING AND WHENEVER DEEMED NECESSARY TO MAINTAIN TREES IN A HEALTHY CONDITION. 4. CONTRACTOR TO REMOVE ALL TAGS AND LABELS PRIOR TO END OF WARRANTY PERIOD.

SHRUB PLANTING SCALE: N.T.S.

1. APPLY ANTI-DESSICANT PRIOR TO DELIVERY.

. PLANT TREE NO HIGHER THAN 50mm ABOVE ORIGINAL GROUND GRADE TO ALLOW FOR SETTLEMENT.

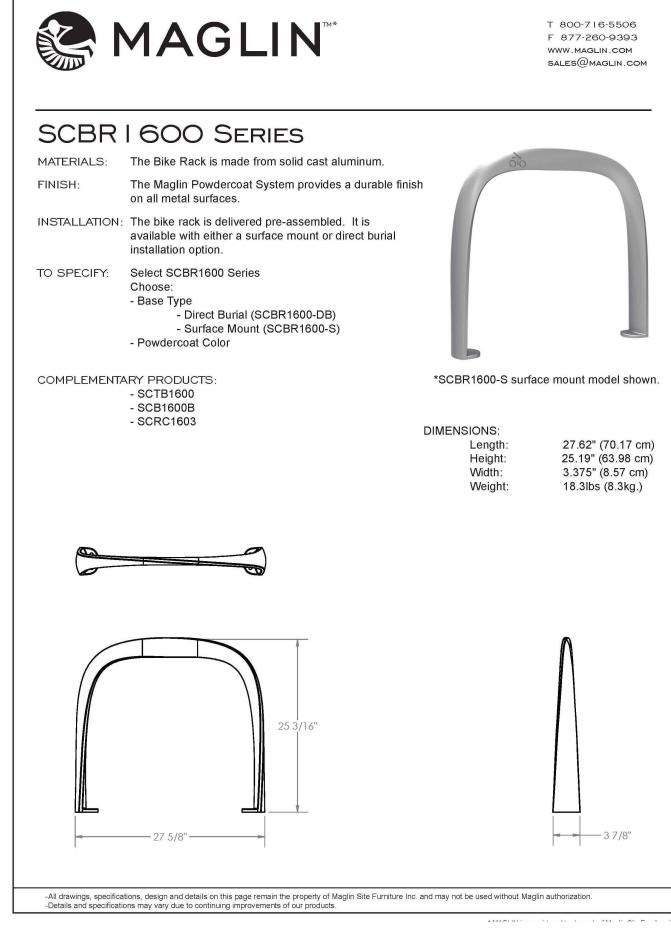




1. MODEL: LXRC1502-32-MS LEXICON WASTE / RECYCLE CONTAINER (63.1cm LENGTH), COLOUR: TBD, MANUFACTURER: MAGLIN, CONTACT JEFF RODDICK 1-800-716-5506 X 1232 (OR APPROVED EQUAL).



2. SURFACE MOUNTED.



- UNIT PAVERS

This drawing is approved under Section 41 of the Planning Act by Council of the Town of Midland by Resolution No.\_\_\_\_ passed the \_\_\_ day of \_\_\_\_\_, or by the Executive Director, Planning Building, and By—law on the\_of\_\_\_\_, \_\_\_pursuant to By-law 2013-13.

Adam Farr, MCIP, RPP

SITE PLAN APPROVAL

KEY PLAN

# NOT FOR CONSTRUCTION ALL DIMENSIONS AND ELEVATIONS ARE IN

	METRES UNLESS OTHERWISE NOTED.					
6	ISSUED FOR SITE PLAN AGREEMENT	WSP	2022-10-06			
5	RE-ISSUED FOR SPA	WSP	2022-02-04			
4	RE-ISSUED FOR SPA	WSP	2020-05-22			
3	RE-ISSUED FOR SPA	WSP	2020-02-18			
2	ISSUED FOR SPA	WSP	2019-03-01			
1	ISSUED FOR REVIEW	WSP	2019-01-30			
No.	REVISIONS TO DRAWING	BY	DATE			

ALL PREVIOUS ISSUES OF THIS DRAWING ARE SUPERSEDED

TRIPAR


MUNICIPALITY

Town of Midland

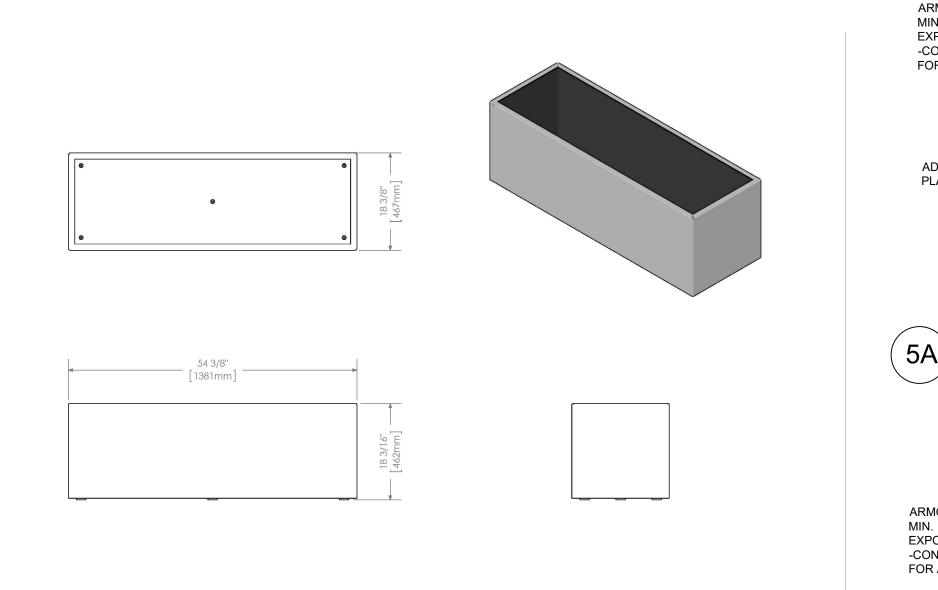
16928 HIGHWAY 12, MIDLAND ON HOTEL AND CONFERENCE CENTRE

LANDSCAPE DETAILS

100 Commerce Valley Dr. West, Thornhill, ON Canada L3T 0A1 t: 905.882.1100 f: 905.882.0055 www.wsp.com



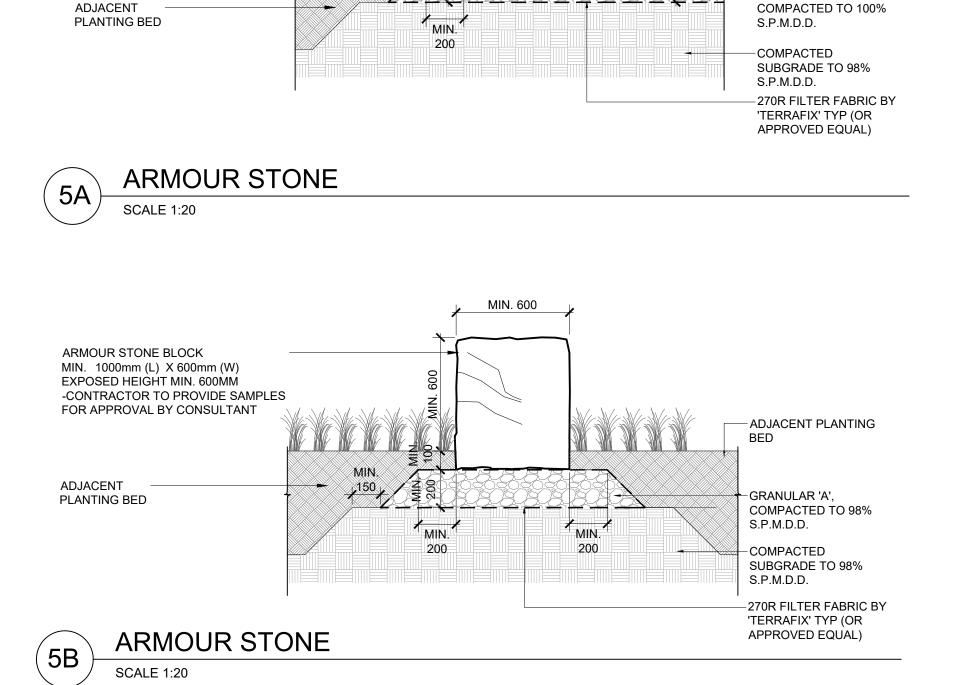
DESIGNED CHECKED C.B M.L. SCALE OCTOBER 2022 PROJECT NUMBER DWG. NUMBER 18M-01620 LD-102



# NOTES:

- 1. MODEL: MLP1500-MPR-R4 PLANTER (138.1cm LENGHT), COLOUR: TBD, MANUFACTURER: MAGLIN, CONTACT JEFF RODDICK 1-800-716-5506 X 1232 (OR APPROVED EQUAL).
- SURFACE MOUNTED.





MAGLIN SITE FURNITURE INC. WWW.MAGLIN.COM TEL.: 800-716-5506 FAX: 877-260-9393

\*\*MAGLIN SITE FURNITURE INC. WWW.MAGLIN.COM TEL.: 800-716-5506 FAX: 877-260-9393

\*\*THE INFORMATION CONTAINED IN THIS DRAWING IS THE SOLE PROPERTY OF MAGLIN SITE FURNITURE INC. ANY REPRODUCTION IN PART OR AS A WHOLE WITHOUT THE WRITTEN PERMISSION OF MAGLIN SITE FURNITURE INC. IS PROHIBITED.

\*\*THE INFORMATION CONTAINED IN THIS DRAWING IS THE SOLE PROPERTY OF MAGLIN SITE FURNITURE INC. IS PROHIBITED.

\*\*THE INFORMATION CONTAINED IN THIS DRAWING IS THE SOLE PROPERTY OF MAGLIN SITE FURNITURE INC. IS PROHIBITED.

\*\*THE INFORMATION CONTAINED IN THIS DRAWING IS THE SOLE PROPERTY OF MAGLIN SITE FURNITURE INC. IS PROHIBITED.

\*\*THE INFORMATION CONTAINED IN THIS DRAWING IS THE SOLE PROPERTY OF MAGLIN SITE FURNITURE INC. IS PROHIBITED.

\*\*THE INFORMATION CONTAINED IN THIS DRAWING IS THE SOLE PROPERTY OF MAGLIN SITE FURNITURE INC. IS PROHIBITED.

\*\*THE SOLE PROPERTY OF MAGLIN SITE FURNITURE INC. IS PROHIBITED.

\*\*THE SOLE PROPERTY OF MAGLIN SITE FURNITURE INC. IS PROHIBITED.

\*\*THE SOLE PROPERTY OF MAGLIN SITE FURNITURE INC. IS PROHIBITED.

\*\*THE SOLE PROPERTY OF MAGLIN SITE FURNITURE INC. IS PROHIBITED.

\*\*THE SOLE PROPERTY OF MAGLIN SITE FURNITURE INC. IS PROHIBITED.

\*\*THE SOLE PROPERTY OF MAGLIN SITE FURNITURE INC. IS PROHIBITED.

\*\*THE SOLE PROPERTY OF MAGLIN SITE FURNITURE INC. IS PROHIBITED.

\*\*THE SOLE PROPERTY OF MAGLIN SITE FURNITURE INC. IS PROHIBITED.

\*\*THE SOLE PROPERTY OF MAGLIN SITE FURNITURE INC. IS PROHIBITED.

\*\*THE SOLE PROPERTY OF MAGLIN SITE FURNITURE INC. IS PROHIBITED.

\*\*THE SOLE PROPERTY OF MAGLIN SITE FURNITURE INC. IS PROHIBITED.

\*\*THE SOLE PROPERTY OF MAGLIN SITE FURNITURE INC. IS PROHIBITED.

\*\*THE SOLE PROPERTY OF MAGLIN SITE FURNITURE INC. IS PROHIBITED.

\*\*THE SOLE PROPERTY OF MAGLIN SITE FURNITURE INC. IS PROHIBITED.

\*\*THE SOLE PROPERTY OF MAGLIN SITE FURNITURE INC. IS PROHIBITED.

\*\*THE SOLE PROPERTY OF MAGLIN SITE FURNITURE INC. IS PROHIBITED.

\*\*THE SOLE PROPERTY OF MAGLIN SITE FURNITURE INC. IS PROHIBITE

BIKE RACKS

NOTES:

1. MODEL: MBR-1600-00008 - SC BIKE RACK, COLOUR: TBD, MANUFACTURER: MAGLIN, CONTACT JEFF RODDICK 1-800-716-5506 X 1232 (OR APPROVED EQUAL). 2. SURFACE MOUNTED.

**BIKE RACK** SCALE: N.T.S.

> JOINT SAND AS PER ARMOUR STONE BLOCK PAVING MANUFACTURER'S MIN. 1000mm (L) X 600mm (W) RECOMMENDATION EXPOSED HEIGHT MIN. 600MM -CONTRACTOR TO PROVIDE SAMPLES 25MM BEDDING SAND FOR APPROVAL BY CONSULTANT COURSE - MIN. 150MM DEEP GRANULAR 'A', COMPACTED TO 100% S.P.M.D.D. -GRANULAR 'A', ADJACENT